

NAS Patuxent River Restoration Advisory Board



PFAS Update Naval Air Station Patuxent River And Webster Outlying Field

28 April 2021

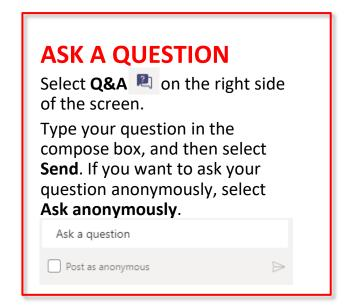
6:00 - 7:00 PM



Technical



- While you wait for the presentation to begin, please familiarize yourself with this Teams Live event.
 - Check your speakers to make sure you have sound.
 - Turn on closed captions if necessary, available in English and Spanish (see instructions below)
 - Get ready for Q&A!
- If you need technical help with teams visit Microsoft support: https://support.microsoft.com/en-us/office/get-started-with-microsoft-teams-live-events-d077fec2-a058-483e-9ab5-1494afda578a



USE LIVE CAPTIONS AND SUBTITLES

To turn on live captions and subtitles, select **Captions/Subtitles On** in your video controls in the Teams toolbar.

To change the caption language, select **Settings > Captions/Subtitles**, and choose the English or Spanish.

Multiple CC Languages Supported





Technical



- The presentation will be shown in full-screen
- During the presentation, there will be audio only, no video
- Questions:
 - In advance via e-mail pax_rab@navy.mil
 - During the meeting via Q&A Feature
 - Names used in the Q&A Feature will only be used for the recorded meeting; you can also select anonymous when asking a question



Agenda



- Introductory Remarks
 - CAPT John Brabazon, Commanding Officer, NAS Patuxent River
- PFAS Update
 - David Steckler, Remedial Project Manager, NAVFAC Washington
- Question and Answer
 - David Steckler
 - Andrew Sochanski, Remedial Project Manager, USEPA
 - Jenny Herman, Remedial Project Manager, MDE
- Closing remarks
 - CAPT John Brabazon



NAS Patuxent River Restoration Advisory Board



PFAS Update Naval Air Station Patuxent River And Webster Outlying Field





Presentation Overview



- What are PFAS and sources of PFAS
- CERCLA and Navy PFAS policy
- Basewide Preliminary Assessments
- Basewide Site Inspections
- SI report contents and schedule
- Future phases of investigation





Per- and Polyfluoroalkyl Substances (PFAS)



- Chemicals of emerging concern
- Found widely in the environment
 - Aqueous film-forming foam (AFFF)
 - -Nonstick cookware
 - Cleaning products
 - -Cosmetics
 - -Paints and varnishes
 - Water resistant clothing





Per- and Polyfluoroalkyl Substances (PFAS)



- Environmentally persistent and bioaccumulate
- Includes thousands of compounds, most still unknown
- USEPA approved analytical method can detect 18 compounds
- Human health screening levels* are available for 3 compounds
 - Perfluorooctane sulfonate (PFOS): 40 parts per trillion (PPT)
 - Perfluorooctanoic acid (PFOA): 40 PPT
 - Perfluorobutanesulfonic acid (PFBS): 400 PPT
- Number of detectable PFAS and screening levels likely to increase in the future

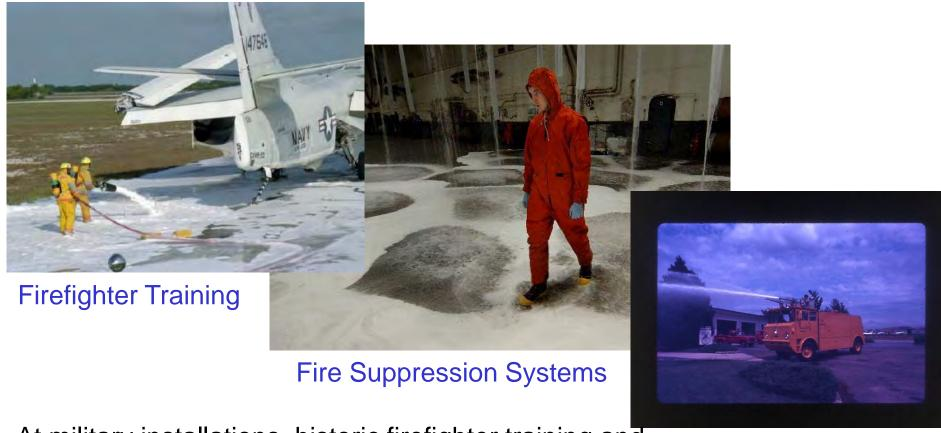






Sources of PFAS in the Environment





At military installations, historic firefighter training and fire suppression using AFFF are the primary sources of PFAS in the environment

Incident Response



CERCLA and Navy PFAS Policy



- Comprehensive Environmental Response, Compensation, and Liability Act
 - -Governs the Environmental Restoration Program
 - -October 2014 DASN(E) Memo
 - "...identify all known and suspected sites where PFOS and/or PFOA may have been released on active and BRAC installations"
 - Prioritized the protection of drinking water
 - Brought potential PFAS sites into ERP Environmental Restoration Program NAS Patuxent River





Comprehensive Environmental Response, Compensation, and Liability Act











Federal Environmental Investigation Process

For more information on EPA processes, visit https://www.epa.gov/superfund For more information on Maryland processes, visit www.mde.maryland.gov





Basewide Preliminary Assessments



- First step in CERCLA process
- "Desktop" evaluation
 - Crash reports
 - -Fire suppression system release reports
 - -Firetruck and equipment check records
 - AFFF purchase records
 - Firefighter interviews
 - Other industrial operations associated with PFAS



PA Results NAS Patuxent River



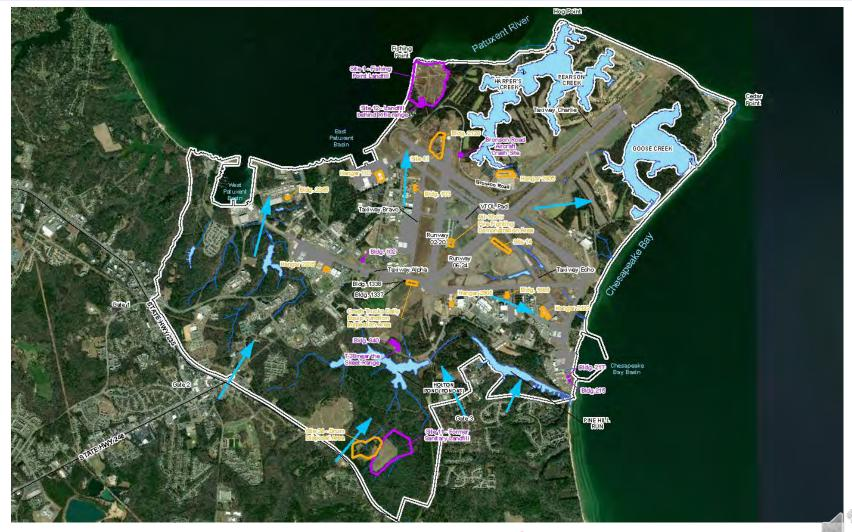
- 16 Areas of Interest (AOIs) identified
 - Firefighter training areas
 - -Firefighter demonstration areas
 - Crash response areas
- 3 ERP sites
 - -Site 34
 - Tested for PFAS unrelated to PA
 - -Two former landfills (Sites 1 and 11)
 - Possible past disposal of AFFF





PA Results NAS Patuxent River







PA Results Webster Field



- 2 AOIs identified
 - AFFF Crash Truck Maintenance Area
 - Historical AFFF equipment spray checks
 - Discontinued in 1990s
 - Since then only checked with water
 - -Fire Station 3 (Building 8076)
 - Storage of AFFF





PA Results Webster Field







Basewide Site Inspections

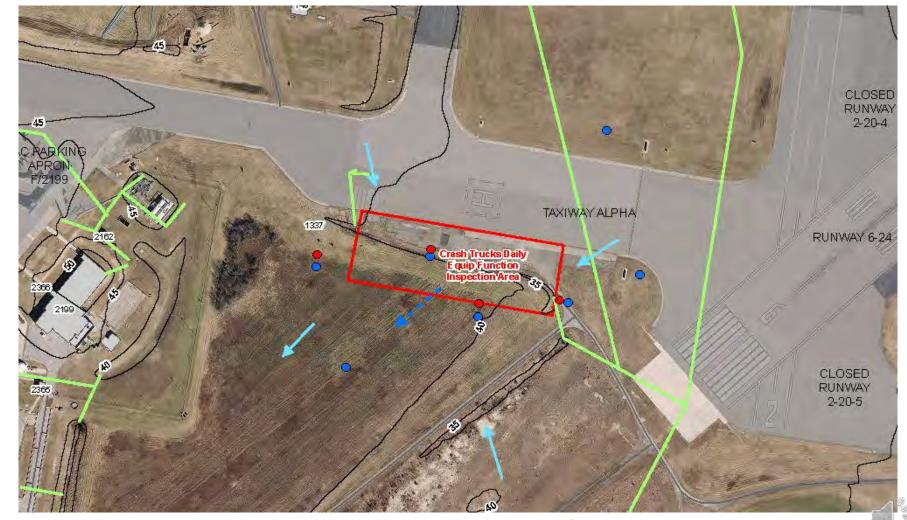


- Second step of CERCLA process
- Answer the question "Is PFAS present in environmental media at identified AOIs?"
- Focuses on likely movement pathways
- Collect
 - -Soil samples
 - -In-situ "grab" groundwater samples
 - Surface water and sediment samples (if present at site)



NAS Patuxent River Crash Truck Equipment Check Area







Webster Field Firehouse 3





Environmental Restoration Program NAS Patuxent River



Conceptual Site Model and Drinking Water Evaluation



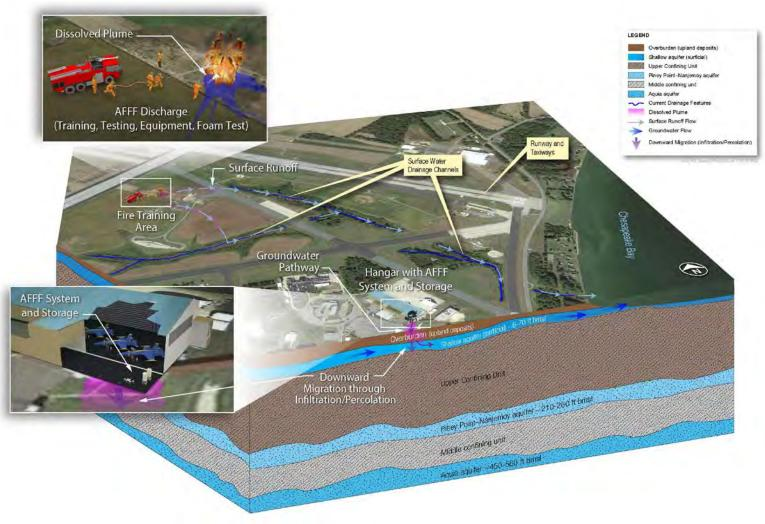
- PFAS releases impact shallow groundwater
- Shallow groundwater discharges to nearby streams and rivers
- Deeper groundwater protected by thick clay layers that isolate aquifers from surface releases
- No known concerns with off-base drinking water supplies
- Both base's drinking water sampled twice
 - No detections of PFAS





Conceptual Site Model

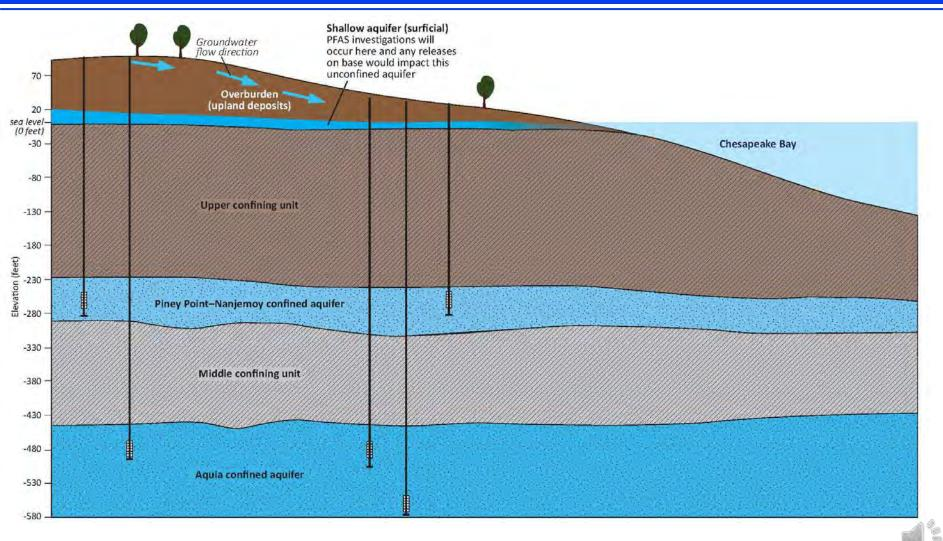






Conceptual Site Model







Site Inspection Results



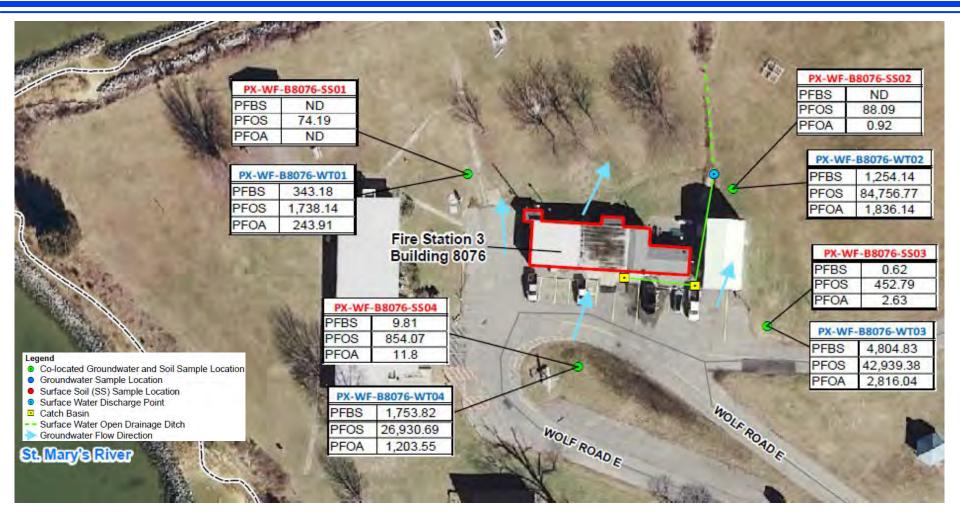
- Fieldwork completed in October 2020
- Received final validated data December 2020
- Detections of PFOS, PFOA, and/or PFBS in groundwater at all 16 Pax River AOIs and both Webster Field AOIs
- Concentrations above applicable screening levels
 - PFOS: 40 PPT
 - PFOA: 40 PPT
 - PFBS: 400 PPT





Firehouse 3



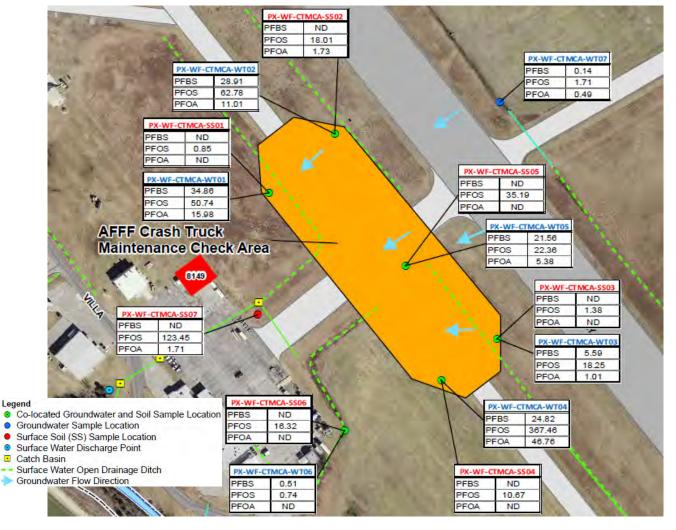






Crash Truck Maintenance Check Area









Site Inspection Results NAS Patuxent River



- PFAS detected at all 16 AOIs
 - 4 contained concentrations of PFOS or PFOA in shallow groundwater above 10,000 PPT
 - 3 contained concentrations of PFOS or PFOA in shallow groundwater between 1,000 PPT and 10,000 PPT
 - 9 contained concentrations of PFOS or PFOA in shallow groundwater between 100 PPT and 1,000 PPT
- The following focuses on the 4 AOIs with concentrations above 10,000 PPT
- Figures for the remaining 12 AOIs are provided at the end of the presentation



NAS Patuxent River SI Results AOIs > 10,000 PPT

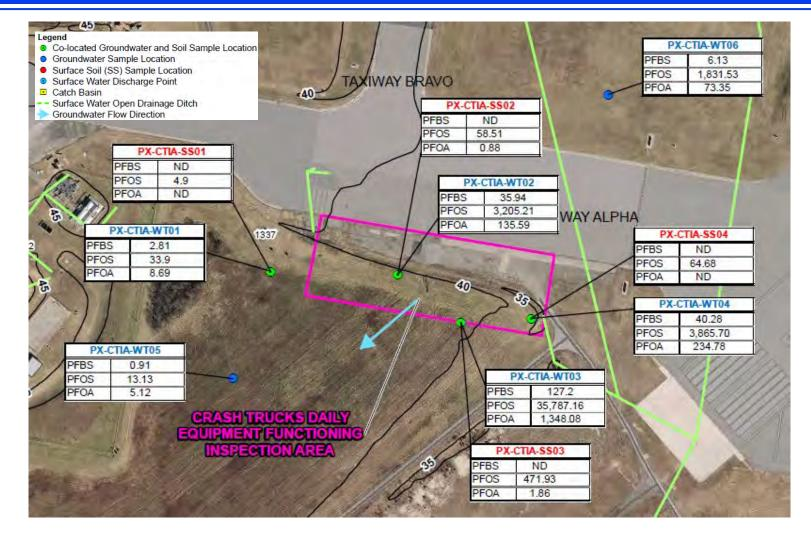






Crash Truck Daily Equipment Inspection Area



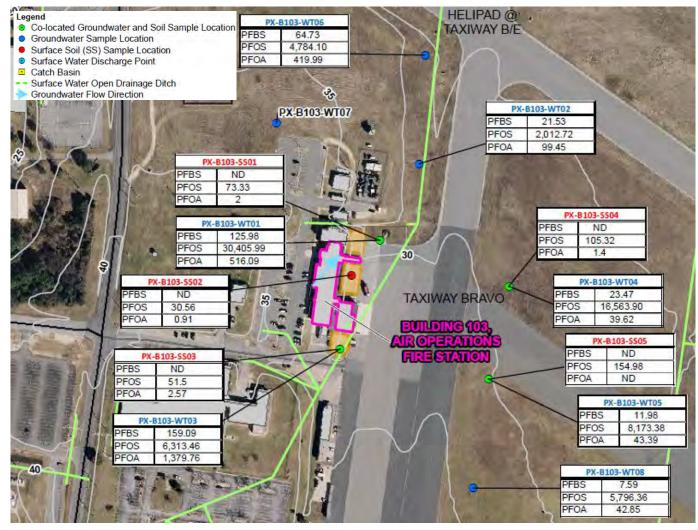






Air Operations Fire Station



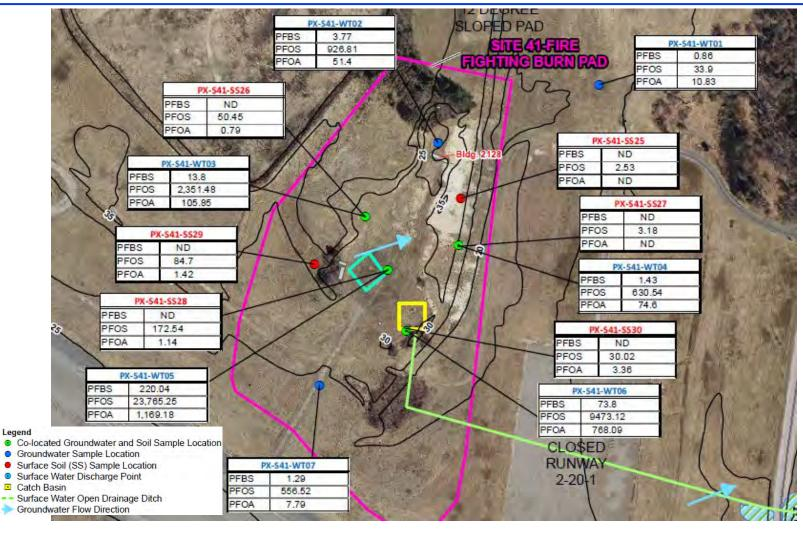






Site 41-Fire Fighting Burn Pad



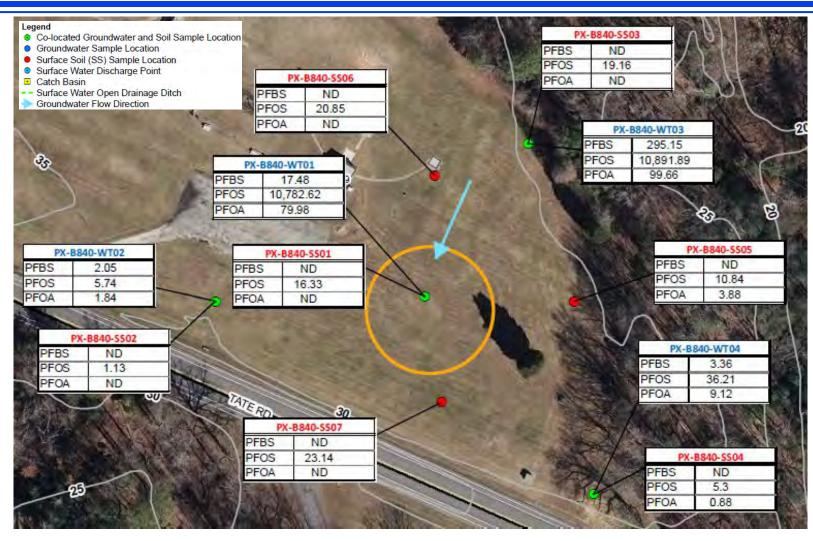






Skeet Range Aircraft Crash Site







Site Inspection Report Contents



- Introduction
- Discussion of each AOI
 - Site Description and history
 - Environmental setting (topography, geology, hydrology, etc).
 - Sampling results and comparison to applicable screening levels
- Summary and Conclusions
- Figures
- Tables
- Appendices





Site Inspection Reports Tentative Schedule



- Webster Field
 - Draft to regulatory partners, March 2021 completed
 - Regulatory comments, April 2021—completed
 - Response to comments, May 2021
 - Final report to public (published on NAS Patuxent River public website*), June 2021





Site Inspection Reports Tentative Schedule



- NAS Patuxent River
 - Drafted in phases to speed release
 - Each phase covers 3 to 4 AOIs
 - Phase I draft to regulatory partners, May 2021
 - Regulatory comments due, June 2021
 - Response to comments, June 2021
 - Draft final report to public, July 2021
 - Future phases drafted as quickly as possible
 - Final report will include all AOIs in single document





Future Phases of Investigation



- Detected PFAS at all AOIs above applicable screening levels
- All will move to the next step of CERCLA process
 - Remedial Investigation
 - Nature and extent of PFAS impacts
 - Fate and transport of PFAS in environmental media
 - Human health and ecological risk assessments
 - \$3.6M awarded in FY2020
 - \$2.2M budgeted this FY





PFAS NAS Patuxent River Restoration Advisory Board



NAS Patuxent River Environmental Restoration Public Website

https://go.usa.gov/xnBga

PFAS

https://www.secnav.navy.mil/eie/pages/pfc-pfas.aspx

https://www.defense.gov/Explore/Spotlight/pfas/

Question and Answer





NAS Patuxent River SI Results



Sampling results and figures for the 12 AOIs with PFOS or PFOA, in groundwater below 10,000 PPT



NAS Patuxent River SI Results AOIs < 10,000 PPT

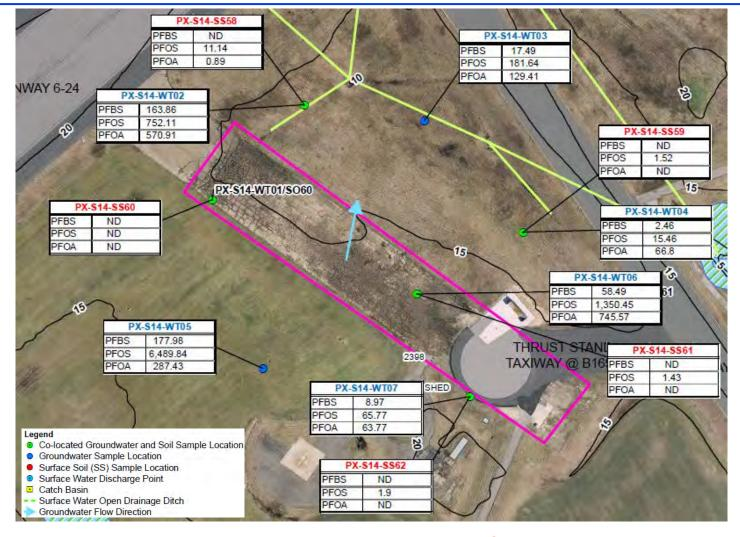






Site 14-Old Fire Fighting Burn Pad

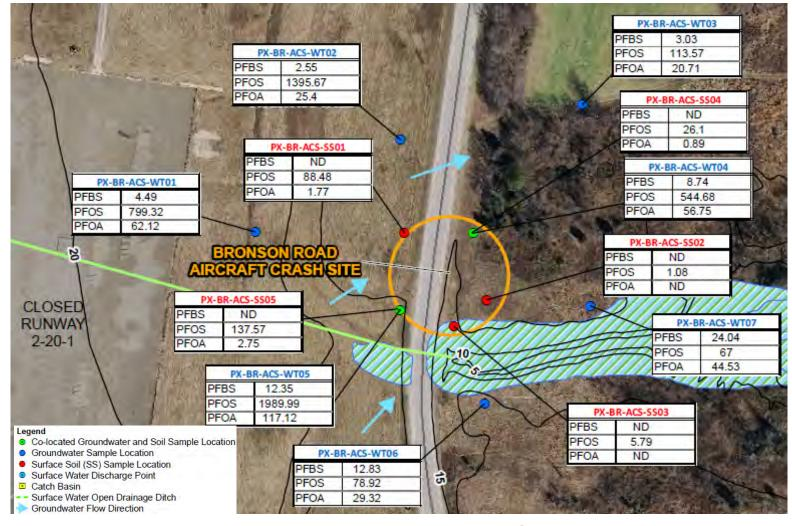






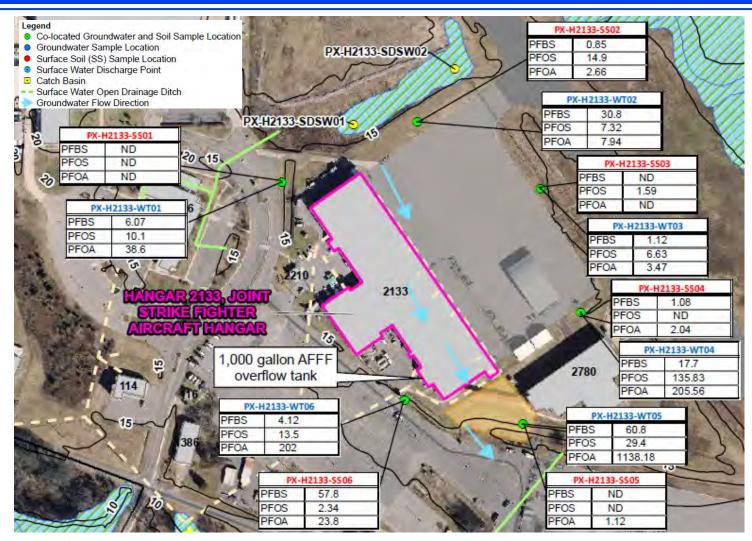
Bronson Road Aircraft Crash Site







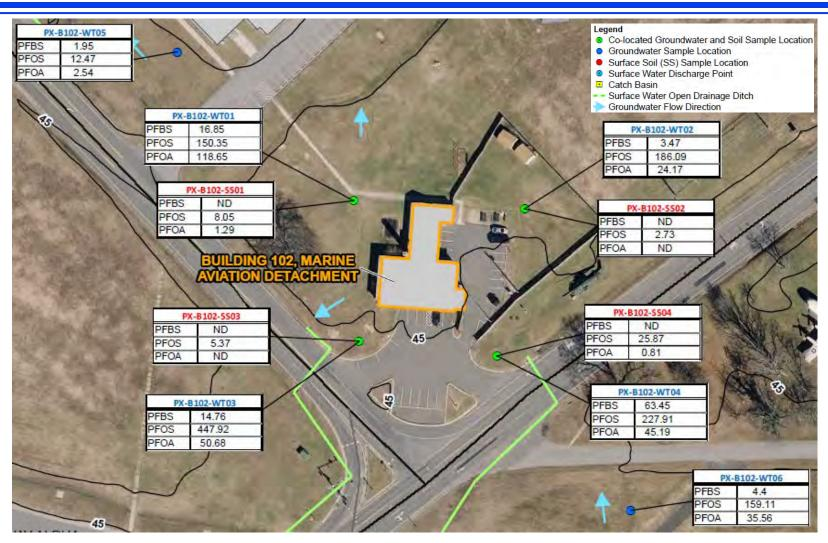






Former Fire Station 2

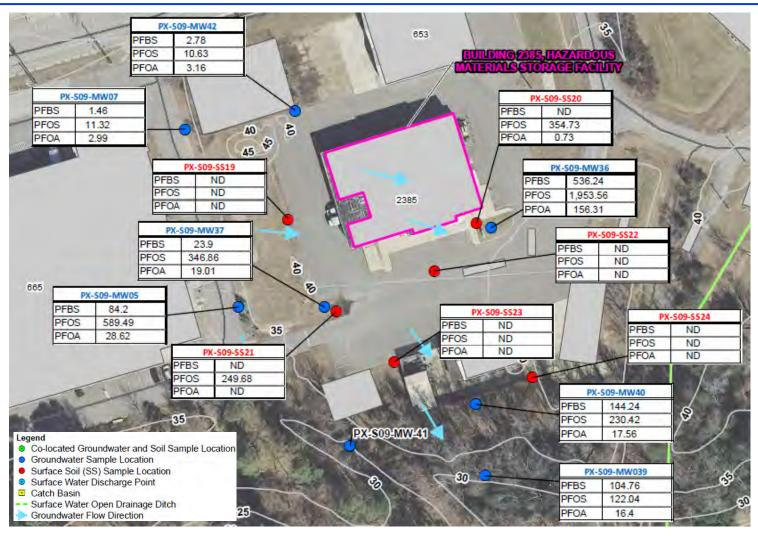






Site 9 (B2385-HAZMAT)

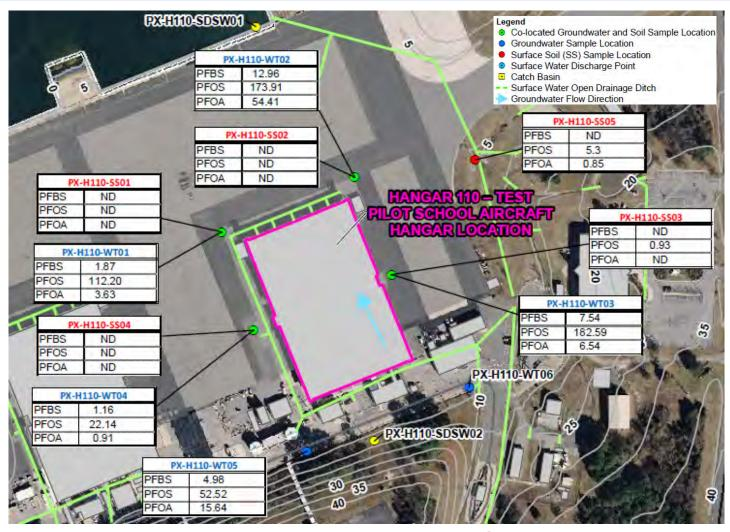






Test Pilot School (Hangar 110)

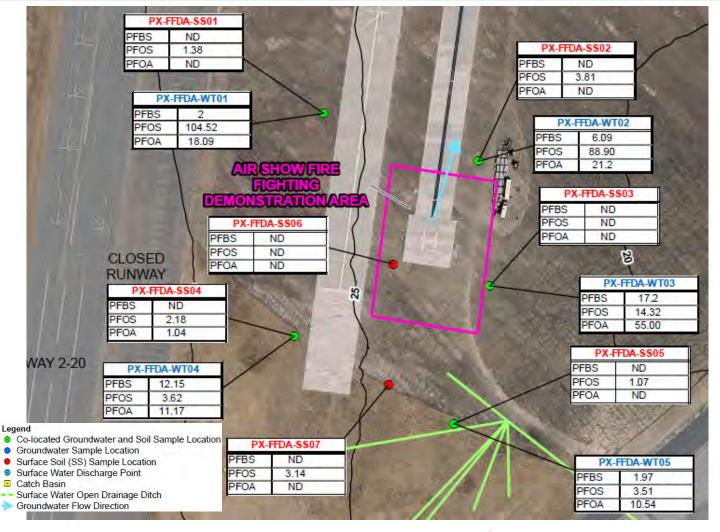






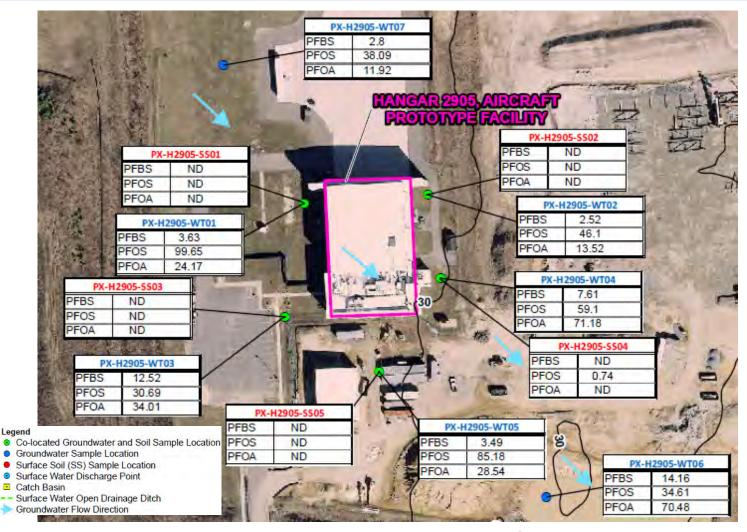
Air Show Fire Fighting Demonstration Area







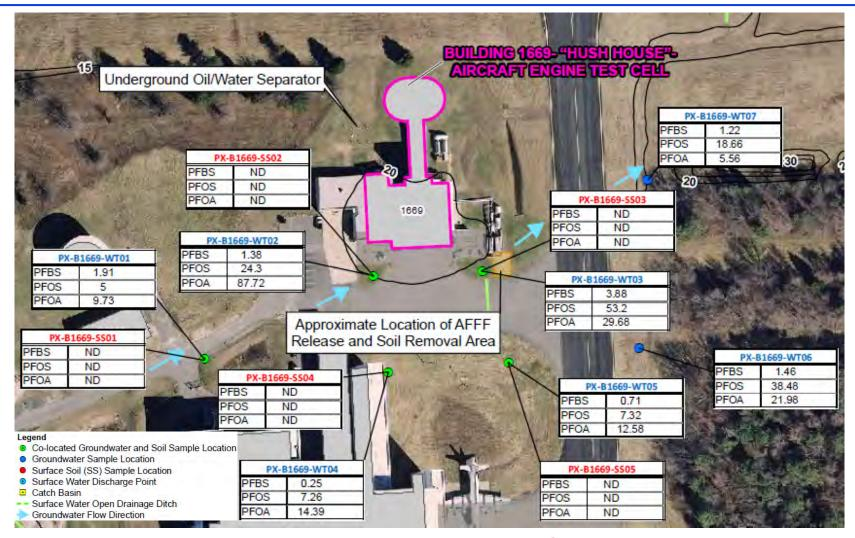






Building 1669







Engine Test Area



